
## PORTRAIT OF THE SHROPSHIRE HILLS REPRINT

Robin Jukes-Hughes

The Shropshire Hills were designated an Area of Outstanding Natural Beauty in 1958, and remain to this day one of the most beautiful, tranquil and unspoilt parts of the country. They have been a popular holiday destination since Victorian times and now attract over half a million visitors a year. Yet get away from the popular valleys and hiking trails and you may not see another person all day.

The Hills are well known for the astonishing variety of their scenery, plants and wildlife, which is due to the varied nature of their underlying rocks. Nowhere else in Britain can one find rocks from ten out of the twelve recognised periods of geological history within such a small area.

This beautifully produced book, illustrated with over 150 of Robin Jukes-Hughes' stunning landscape and natural history photographs, captures the Shropshire Hills in all their glory and will be a fine memento for visitor and local alike.



### ABOUT THE AUTHOR

Robin Jukes-Hughes lives in


Shropshire and runs Shropshire Hills Photography from his home south of Shrewsbury. He provides images to the National Trust, Shropshire Tourism and similar organisations, and his postcards, prints and calendars are sold widely across the county.

#### HALSGROVE CATALOGUE

The full Halsgrove catalogue is available free or visit www.halsgrove.com for regional and category listings of available titles.

Halsgrove Publishing Halsgrove House, Ryelands Business Park, Bagley Road, Wellington, Somerset TA21 9PZ Tel: 01823 653777 Fax: 01823 216796 www.halsgrove.com e-mail: sales@halsgrove.com

### HALSGROVE TITLE INFORMATION




Format:	Hardback, 144 pages, 214x230mm,
	profusely illustrated in colour throughout
Price:	£14.99
ISBN:	978 1 84114 936 3
Imprint:	Halsgrove
Published:	May 2009 reprinted May 2012



# Great Books from your Local Bookseller

# SHROPSHIRE HILLS ш Η ш 0 PORTRAIT



Looking South from Manstone Rock







#### THE LONG MYND


The Long Abriel was born 560 million years ago clase to the Artastric Circle. The sedimentary necks were laid down in Loyers, a foil like the pages of a look. Each movements hided them on their side on their panney north, in that the text, except scarge on the Wideh aide and deproject a valleys known loading. In a baches on bolkows in the Stretton Wide, A Nothitic tacke northe known and the Portsey runs along the spine of the Myrdi from north is such and a number of forenze ago taution that loweds have been forenal long. An ten may pail to rein todary star loweds Carting Kill Wideh.

The Alyrd first became popular as a toxinit destination in the 1865s when it was advented as 'Englard's Little Satzesland'. The National Totat carquired 5000 areas of in 1985s and established their offices, shop and restaures in Carding Mil Valley, et wyoss lister. They maintain a network of histog traik and belows across the Mynd, and mange the heathland as a haltat for binds and widdle. The National Totat Alarma Totat and programme for about 24,000 Children aready, mainty in on the utraik West Midfards.

6



Jonathan's Rock Looking down the Batch Valley from Jonathan's Rock. Logend has it that a drover called Jonathan used to meet his lady here, and flung immedit to his death one day when she failed to turn up



Carding Mill Valley in Winter.



The Clun Hills and Valley

Example of a double-page spread.